AS APPROVED BY DES MOINES CITY COUNCIL ON 9/30/10

SECOND ADDENDUM TO THE FIRST DEVELOPMENT AGREEMENT REGARDING COMPENSATION FOR DEDICATED AND DEEDED RIGHTS OF WAY AND PURCHASE OF RIGHT OF WAY FRONTAGE

WHEREAS this Second Addendum to the First Development Agreement Regarding Compensation for Dedicated and Deeded Rights of Way" (hereinafter "Second Addendum") is entered into between the City of Des Moines (hereafter "City") and the Port of Seattle (hereafter "Port") to amend the terms and conditions under which the Port will acquire from the City the surplus rights of way within the Des Moines Creek Business Park site (hereafter "DMCBP") and the City will acquire from the Port the land needed to complete expansion of 24th Avenue South and South 216th Street fronting the DMCBP; and

WHEREAS the City and the Port entered into the "First Development Agreement – City of Des Moines and Port of Seattle – Development of the Des Moines Creek Business Park Property" (hereinafter the "First Development Agreement") on July 11, 2005; and

WHEREAS the following section of the First Development Agreement and First Addendum to the First Development Agreement is superseded by this Second Addendum for purposes of this Agreement:

"Step 3. Street Vacation Process.

(1) Street vacation will be requested. The parties recognize that the Port will request that certain city streets located on the property be vacated before beginning work. The parties recognize that the work to be performed by the Port, including but not limited to rough and final grading, utility installation or removal, surface water facilities, street and road construction, and building construction, will be more difficult and costly if the streets are not vacated. The parties agree that the street vacations shall be reviewed in concert with review of the Second Development Agreement - Conceptual Master Plan. The parties agree that no decision on the street vacations shall occur prior to a decision on the Second Development Agreement - Conceptual Master Plan."

WHEREAS, the City Council adopted Resolution 1049 on July 5, 2007, which proposed to modify the sequence of approvals and agreements for street vacation approval by the City as set forth in the First Development Agreement in part by completing vacation of the Dedicated Streets and conveyance to the Port of the Deeded Streets *prior* to final developer selection and completion of the Second Development Agreement; and

WHEREAS, the City Council held a public hearing on February 14, 2008 to vacate the Dedicated Streets and concurrently approve transfer of the

Deeded Streets contingent on approval of the developer's master plan and full execution of the Second Development Agreement; and

WHEREAS, in May 2008 the City and the Port entered into the First Addendum to the First Development Agreement Regarding Compensation for Dedicated and Deeded Rights of Way (the "First Addendum") to establish the terms and conditions for vacation of Dedicated Streets and transfer of the Deeded Streets from the City to the Port, including adoption of a payment schedule consistent with DMMC 12.12.060 and Chapter 35.79 RCW; and

WHEREAS, DMMC 12.12.060 establishes conditions precedent to passage of an ordinance providing for vacation of a right of way; and

WHEREAS, the City Council in its discretion agreed to waive the timing of the compensation provisions of DMMC 12.12.060 for the purposes of this First Addendum only, to allow compensation to be paid for the Properties rather than pursuant to the cash sale terms of DMMC 12.12.060, understanding that the City shall receive fair market value for the Properties under the terms of this First Addendum and that Ordinance 1428 and Ordinance 1429 shall only be effective upon payment to the City in accordance with this First Addendum; and

WHEREAS, the City Council determined that it would be in the public interest to vacate the Dedicated Streets and sell the Deeded Streets in the Project property area; and

WHEREAS, in 2008 the Port solicited proposals through a competitive process from real estate development firms interested in developing the DMCBP site, and ultimately selected a developer and began negotiating the terms of a land lease agreement; and

WHEREAS, in fall 2008 the Port and the selected developer did not come to an agreement on the land lease because of the national recession and other factors; and

WHEREAS, since 2008 the Port has continued with planning efforts to better position the DMCBP for development as the regional economy improves; and

WHEREAS, since 2008 the City has invested nearly \$2 million in the planning and design of offsite infrastructure supporting the DMCBP, and is actively pursuing federal and state funds to construct this infrastructure; and

WHEREAS, the City's roadway design efforts have identified the Right of Way Acquisition needed by the City, which acquisition will improve the City's ability to acquire grants and loans and begin construction of the Roadway Improvements as early as 2011 if such funds become available; and

WHEREAS, the parties have now concluded based on this additional Port and City planning and design that approval of the developer's master plan and

full execution of the Second Development Agreement, as required by the First Development Agreement and First Addendum, is no longer necessary to complete transfer of the Properties, and that transfer of the Properties at this time along with the Right of Way Acquisition would benefit both the Port and the City; and

WHEREAS, the Port's planning work and the City's design efforts have identified the need for some changes to Ordinance 1428 and Ordinance 1429 from 2008, effecting the right of way vacations and deeded street transfers; and

WHEREAS, the City Council held a public hearing on June 10, 2010 to repeal Ordinance 1428 and Ordinance 1429, and to enact new ordinances that vacate the Dedicated Streets and concurrently approve transfer of the Deeded Streets, subject to execution of this Second Addendum; and

WHEREAS, the City Council also discussed accepting statutory warranty deeds for Right of Way Acquisition, and a related Slope and Utility Easement needed for the Roadway Improvements, subject to execution of this Second Addendum; and

WHEREAS, the City and the Port now enter into this Second Addendum to establish the terms and conditions for the vacation of Dedicated Streets, transfer of the Deeded Streets from the City to the Port and acquisition of rights of way and easements needed for the Roadway Improvements, including agreement on a payment schedule consistent with DMMC 12.12.060 and Chapter 35.79 RCW; and

NOW, THEREFORE, the City and the Port agree as follows:

I. Definitions

As used in this Second Addendum, unless the context or subject matter clearly requires otherwise, the words or phrases defined in this section shall have the indicated meanings.

"City" means the City of Des Moines.

"Closing" means the date described in Section III (E) below.

"Construction License" means the temporary construction license needed by the City from the Port to construct the Roadway Improvements.

"**DMMC**" means the Des Moines Municipal Code.

"Dedicated Streets" means the streets identified in Exhibit I that were dedicated to King County or the City as part of the subdivision approval process for the neighboring properties.

"Deeded Streets" means the streets identified in Exhibit II that the City owns in fee simple.

"Easement" means that slope and utility easement needed by the City to facilitate construction of the Roadway Improvements and the Project.

"Escrow Agreement" means instructions to an escrow agent prepared by the parties to effect the simultaneous recording of City ordinances, deeds, easements and licenses vacating rights of way, transferring properties between the parties, and facilitating construction of roadway improvements."

"Ordinances" means Ordinances10-069 and 10-070 (1) setting out the revised legal descriptions for the Dedicated Streets and (2) setting out the revised legal descriptions of the Deeded Streets. These Ordinances are hereby incorporated by this reference.

"Port" means the Port of Seattle.

"Project" means the Des Moines Creek Business Park (DMCBP).

"Properties" means the Dedicated Streets and the Deeded Streets.

"Right of Way Acquisition" means the Port property identified in Exhibit III needed by the City to complete the Roadway Improvements.

"Roadway Improvements" means the widening of 24th Avenue S. and S 216th Street as generally identified in the Transportation Gateway Project Design Report, December, 2009.

II. Introduction and Purpose

This Second Addendum establishes a written agreement between the City and the Port regarding the responsibilities of the parties and procedures to be followed in the preparation and processing of all necessary documents needed to achieve transfer of the Properties and the Right of Way Acquisition. The parties intend that the Project proceed in such a manner to satisfy the applicable ordinances, resolutions, policies, and environmental requirements of the City and the Port.

III. Terms

- A. Description of the Properties. The Properties consist of 497,738 s.f +/- (approximately 11.43 acres), which are 334.387 s.f +/- (approximately 7.68 acres) of Dedicated Streets and 163,351 s.f. +/- (approximately 3.75 acres) of Deeded Streets as depicted and more fully described in the Ordinance 10-069 (Dedicated Streets Exhibit I) and Ordinance 10-070 (Deeded Streets Exhibit II).
- **B.** Right of Way Acquisition. The Right of Way Acquisition needed for the Roadway Improvements consists of 123,889 s.f. +/- (approximately 2.84 acres). This acquisition shall be effected by the Port's execution of the Statutory Warranty Deed attached as **Exhibit III.** The Port's execution of the Statutory Warranty Deed is contingent upon approval of the Right of Way Acquisition by the Federal Aviation Administration (FAA).

To further facilitate construction of the Roadway Improvements and the Project, the City also requests the Port's execution of the Easement attached as **Exhibit IV** and the Construction License attached as **Exhibit V**.

- C. Compensation Due: The parties agree to a fair market value for the Properties and the Right of Way Acquisition of \$6.00 per square foot. This valuation is based on the "Complete Appraisal Presented as a Summary Report, Des Moines Creek Business Park, as of September 21, 2010", prepared by GVA Kidder Mathews dated September 21, 2010.
 - (i) Properties. The Port's payment to the City for the Properties is determined by the total square footage of the Properties (497,738 square feet) multiplied by the per square foot fair market value of the Properties (\$6.00) which equals \$2,986,428.
 - (ii) Right of Way Acquisition. The compensation that the City will pay the Port for the Right of Way Acquisition is determined by the total square footage of the needed frontage (123,889 square feet) multiplied by the per square foot fair market value of the frontage (\$6.00) which equals \$743,334. This amount shall be deducted from the compensation to be paid by the Port resulting in a net payment to the City of \$2,243,094.
 - (iii) Easement; Construction License. The Port and the City acknowledge that the Easement is mutually beneficial, and the Port agrees to convey the Easement at no cost to the City. In addition, the Port agrees to grant the Construction License to the City at no cost.

- **D.** Payment. The Port shall pay the City at Closing the net payment as described in paragraph III(C)(ii) above from funds currently in escrow as a result of the First Addendum, and in accordance with the Escrow Agreement to be provided..
- E. Closing; Closing Costs. Closing shall occur within thirty (30) days of the Port's receipt of the FAA's approval of the Right of Way Acquisition. The parties agree each will pay one-half of the escrow fee and recording fees.

F. Closing Documents.

- a. Port's Documents. At Closing, the Port shall deliver the following documents:
 - i. Executed original Statutory Warranty Deed reflecting the Right of Way Acquisition;
 - ii. Executed original Slope and Utility Easement;
 - iii. Executed original Construction License; and
 - iv. Such other documents as the escrow agent requires for Closing.
- b. City's Documents. At Closing, the City shall deliver the following documents:
 - i. City of Des Moines Ordinances Nos. 10-069 and 10-070.
 - ii. Executed original Statutory Warranty Deed reflecting the Deeded Street Sale
 - iii. Such other documents as the escrow agent requires for Closing.
- G. Second Development Agreement. The City and the Port agree that a Second Development Agreement shall provide for City cost reimbursement for the Port's proportionate share of the design, right of way and construction costs related to the Roadway Improvements, future transportation impact fees and other project related improvements.

IV. Entire Understanding, Modification, and Authority

- **A. Modification.** This Second Addendum may be amended or modified only by mutual agreement of the parties expressed in writing.
- **B. Jurisdictional Authority.** This Second Addendum is specific to the Project and is not intended to transfer any degree of jurisdictional

authority held by one party to the other party, nor is it to be misconstrued as recognition of jurisdictional authority which either party may duly claim.

V. Termination

To the extent Closing fails to occur as provided in Section III(E) above, the City may repeal any applicable ordinances and they shall be considered a nullity, and the City's ownership interest in the Properties shall revert to the status the City enjoyed prior to entering into this Second Addendum.

VI. Effective Date

This Second Addendum must be approved by the City Council of the City of Des Moines and the Port Commission of the Port of Seattle and shall become effective on the date of final signature below.

VII. Exhibits

This Second Addendum includes the following Exhibits and each is fully incorporated herein.

Exhibit I - Ordinance 10-069 - Dedicated Streets

Exhibit II - Ordinance 10-070 - Deeded Streets

Exhibit III – Statutory Warranty Deed – Right of Way Acquisition

Exhibit IV – Slope and Utility Easement

Exhibit V – Temporary Construction License

CITY OF DES MOINES

At the direction of the Des Moines City	y
Council taken at an open public meeting or	n
·	
Anthony A. Piasecki, City Manager	
Date:	

APPROVED AS TO FORM

Pat Bosmans, City Attorney City of Des Moines	
Date:	
	PORT OF SEATTLE
	At the direction of the Port Commission of the Port of Seattle taken at an open public meeting on
	Tay Yoshitani, Chief Executive Officer
APPROVED AS TO FORM	Date:
Soojin E. Kim Senior Port Counsel Port of Seattle	
Date:	

SECOND ADDENDUM TO THE FIRST DEVELOPMENT AGREEMENT REGARDING COMPENSATION FOR DEDICATED AND DEEDED RIGHTS OF WAY AND PURCHASE OF RIGHT OF WAY FRONTAGE

City of Des Moines
Ordinance 10-069
(Vacation of Dedicated Right of way)

EXHIBIT I

PLANNING, BUILDING, PUBLIC WORKS 05/14/2010

DRAFT ORDINANCE NO. 10-069

AN ORDINANCE OF THE CITY OF DES MOINES, WASHINGTON, repealing Ordinance No. 1428 (uncodified) and vacating by the petition method City rights-of-way known as South 212th Street, South 213th Street, South 214th Street, 20th Avenue South, 20th Place South, 21st Avenue South, and 22nd Avenue South located in and abutting a portion of property commonly known as the Port of Seattle "Buy-Out" area within the City of Des Moines, subject to the applicant's compliance with requirements set forth herein.

WHEREAS, the Port of Seattle has filed a petition to vacate certain City rights-of-way within territory which has been acquired by the Port of Seattle for purposes related to Sea-Tac International Airport and aircraft noise mitigation, and

WHEREAS, a Development Agreement between the Port of Seattle and City of Des Moines (the First Development Agreement) executed on July 11, 2005 contemplates the vacation of public rights of way to provide for future redevelopment of property in the Port of Seattle "Buy-Out" area, and

WHEREAS, no apparent municipal use of the said rights-of-way continues to exist, but the Port has reason to convert the rights-of-way to commercial purposes, and

WHEREAS, the Midway Sewer District and the Highline Water District have existing facilities in portions of the city streets requested to be vacated which will continue to provide service to other properties and require easements to be granted to allow for their continued use, and

WHEREAS, DMMC 12.12.040 adopts the street vacation procedures of chapter 35.79 RCW, and

WHEREAS, RCW 35.79.010 authorizes the City Council to initiate such street vacation procedures by resolution and further requires setting of a public hearing and date for Council action which was, in this case, established by Resolution No. 1062 fixing the public hearing for February 14, 2008, to be followed by Council action, and

WHEREAS, notice of the public hearing was given in accordance with law and the public hearing was held before the City Council of the City of Des Moines on February 14, 2008, and all persons wishing to be heard were heard, and

WHEREAS, the City Council of the City of Des Moines passed this Ordinance to a second reading on February 28, 2008, and

WHEREAS, the City Council continued the second reading of this Ordinance to March 6, 2008, and

whereas, no objections to vacation were filed by any abutting property owners prior to the hearing, and the Council finds that no person has demonstrated special injury due to substantial impairment of access to such person's property, and

WHEREAS, the Council voted to adopt Ordinance 1428 on February 28, 2008 subject to certain conditions of approval, and

WHEREAS, progress toward completing conditions of approval related to Ordinance No. 1428 has been achieved, but full and complete satisfaction of these conditions is contingent upon release of funds for compensation of vacated property described herein and the execution of deeds to transfer said property, and

WHEREAS, since the passage of Ordinance No. 1428, the City of Des Moines and Port of Seattle have developed an alternate legal description that integrates better with recent efforts by the City to expand and improve right-of-way for South 216th Street and 24th Avenue South adjacent to Port of Seattle property, and

WHEREAS, supplemental title research since the passage of 1428 has also resulted in some corrections to the descriptions of property requested to be vacated, and

WHEREAS, a new public hearing is required to repeal Ordinance No. 1428, and

WHEREAS, public noticing requirements related to vacating of public property under RCW 39.33.020 have been completed, and

WHEREAS, pursuant to RCW 35.79.010 the City Council by resolution set a public hearing for June 10, 2010

which was, in this case, established by Resolution No. 1124, to be followed by Council action, and

WHEREAS, notice of the public hearing was given in accordance with law and the public hearing was held before the City Council of the City of Des Moines on June 10, 2010, and all persons wishing to be heard were heard, and

WHEREAS, the Council finds that there is no public need sufficient to maintain City ownership of the streets legally described herein and as depicted on the map marked Exhibit "A" to this ordinance and it is in the public interest to surplus these properties and sell them to the Port of Seattle to allow for redevelopment for Business Park purposes subject to the conditions of approval contained herein, and

WHEREAS, the Council finds that vacation of the rights-of-way legally described herein and as depicted on the map marked Exhibit "A" to this ordinance, is in the public interest; now therefore,

THE CITY COUNCIL OF THE CITY OF DES MOINES ORDAINS AS FOLLOWS:

- Sec. 1. Findings adopted. Based on the evidence presented, the City Council adopts the following findings of fact:
- (1) The public rights-of-way which are the subject of this ordinance consist of segments of public rights-of-way (South 212th Street, South 213th Street, South 214th Street, 20th Avenue South, 20th Place South, 21st Avenue South, 22nd Avenue South) located within the "buy-out" area which is geographically bounded on the north by the Des Moines city limits, on the east by 24th Avenue South, on the south by South 216th Street, and on the west by the SR-509 right-of-way and property largely consisting of Des Moines Creek and its associated slopes and open spaces.
- (2) The public rights-of-way which are the subject of this ordinance are improved for transportation purposes, have previously been opened for transportation purposes, and are not subject to vacation by operation of law under the Laws of 1889-90.
- (3) The public rights-of-way which are the subject of this ordinance are not necessary for present and future use by public utilities or for native growth protection

because present and future needs for use by public utilities will be met by appropriate easements retained by the City or granted by the property owner abutting the rights-of way proposed to be vacated and critical areas to be mapped and protected with the use of protective environmentally critical areas tracts or easements prior to future site development.

- (4) The public rights-of-way which are the subject of this ordinance are surplus to the present and future needs of the citizens of the City of Des Moines for transportation purposes, and it is in the public interest to vacate these rights-of-way, and to aggregate these properties along with surrounding properties to provide for future redevelopment and increased tax base.
- (5) The repeal of Ordinance No. 1428 to improve the legal description of property requested to be vacated with respect to future street work related to South $216^{\rm th}$ Street and $24^{\rm th}$ Avenue South and to reflect updated title information is necessary and in the public interest.
- Sec. 2. Repealer. Sections 1 through 6 of Ordinance No. 1428 (uncodified) are each repealed.
- Sec. 3. Right-of-way vacation. Subject to the requirements set forth in this ordinance, the following legally described public rights-of-way as depicted on the attached map entitled Exhibit "A" are vacated and the property within the rights-of-way so vacated shall belong to the respective abutting property owners, one-half to each as required by RCW 35.79.040, subject to the conditions set forth in section 3 of this ordinance:

THAT PORTION OF THE NORTHWEST QUARTER, SECTION 9, TOWNSHIP 22 NORTH, RANGE 4 EAST, W.M., KING COUNTY, WASHINGTON, INCLUDED WITHIN STRIPS OF LAND DESCRIBED AS FOLLOWS:

ALL THAT 60 FOOT WIDE RIGHT OF WAY FOR SOUTH 212TH STREET, LYING WEST OF THE WESTERLY RIGHT OF WAY MARGIN OF 24TH AVENUE SOUTH AND LYING EAST OF THE NORTH-SOUTH CENTERLINE OF SAID NORTHWEST QUARTER; TOGETHER WITH

ALL THAT 30 FOOT WIDE RIGHT OF WAY FOR SOUTH 213^{TH} STREET, LYING EAST OF THE EASTERLY RIGHT OF WAY MARGIN OF 22^{ND} AVENUE SOUTH; TOGETHER WITH

ALL THAT 60 FOOT WIDE RIGHT OF WAY FOR SOUTH 214TH STREET, LYING EAST OF THE EASTERLY RIGHT OF WAY MARGIN OF 20TH AVENUE SOUTH AND LYING WEST OF THE SOUTHERLY EXTENSION OF THE EAST LINE OF LOT 7, PLAT OF LINDA LOU AS RECORDED IN VOLUME 57 OF PLATS, PAGE 54, RECORDS OF SAID COUNTY; TOGETHER WITH

ALL THAT 30 FOOT WIDE RIGHT OF WAY FOR SOUTH 214TH STREET, LYING EAST OF THE SOUTHERLY EXTENSION OF THE EAST LINE OF LOT 7, PLAT OF LINDA LOU AS RECORDED IN VOLUME 57 OF PLATS, PAGE 54, RECORDS OF SAID COUNTY AND LYING WEST OF THE WESTERLY RIGHT OF WAY MARGIN OF 24TH AVENUE SOUTH; TOGETHER WITH

ALL THAT 60 FOOT WIDE RIGHT OF WAY FOR 20TH AVENUE SOUTH, LYING SOUTH OF THE EASTERLY EXTENSION OF THE NORTH LINE OF KING COUNTY SHORT PLAT NO. 978038, AS RECORDED UNDER RECORDING NO. 8008270717, RECORDS OF SAID COUNTY AND LYING NORTH OF THE EASTERLY EXTENSION OF THE SOUTH LINE OF KING COUNTY SHORT PLAT NO. 978039, AS RECORDED UNDER RECORDING NO. 8008270718, RECORDS OF SAID COUNTY; TOGETHER WITH

ALL THAT 30 FOOT WIDE RIGHT OF WAY FOR 20TH AVENUE SOUTH, LYING NORTH OF THE EASTERLY EXTENSION OF THE NORTH LINE OF KING COUNTY SHORT PLAT NO. 978038, AS RECORDED UNDER RECORDING NO. 8008270717, RECORDS OF SAID COUNTY AND LYING SOUTH OF THE WESTERLY EXTENSION OF THE SOUTHERLY RIGHT OF WAY MARGIN OF SOUTH 212TH STREET; TOGETHER WITH

ALL THAT 30 FOOT WIDE RIGHT OF WAY FOR 20TH
AVENUE SOUTH, LYING SOUTH OF THE EASTERLY
EXTENSION OF THE SOUTH LINE OF KING COUNTY
SHORT PLAT NO. 978039, AS RECORDED UNDER
RECORDING NO. 8008270718, RECORDS OF SAID
COUNTY AND LYING NORTH OF THE NORTHERLY RIGHT
OF WAY MARGIN OF SOUTH 216TH STREET; TOGETHER
WITH

ALL THAT 60 FOOT WIDE RIGHT OF WAY FOR 21ST AVENUE SOUTH, LYING SOUTH OF THE SOUTHERLY RIGHT OF WAY MARGIN OF SOUTH 212TH STREET AND LYING NORTH OF THE NORTHERLY RIGHT OF WAY MARGIN OF SOUTH 216TH STREET, EXCEPT ALL THAT

60 FOOT WIDE RIGHT OF WAY FOR SOUTH 214TH STREET; TOGETHER WITH

ALL THAT 60 FOOT WIDE RIGHT OF WAY FOR 22ND AVENUE SOUTH, LYING SOUTH OF THE WESTERLY EXTENSION OF THE NORTH LINE OF THE PLAT OF LINDA LOU, AS RECORDED IN VOLUME 57 OF PLATS, PAGE 54, RECORDS OF SAID COUNTY AND LYING NORTH OF THE NORTHERLY RIGHT OF WAY OF SOUTH 214TH STREET; TOGETHER WITH

ALL THAT 30 FOOT WIDE RIGHT OF WAY FOR 22ND AVENUE SOUTH, LYING SOUTH OF THE SOUTHERLY RIGHT OF WAY MARGIN OF SOUTH 212TH STREET AND LYING NORTHERLY OF THE WESTERLY EXTENSION OF THE NORTH LINE OF THE PLAT OF LINDA LOU, AS RECORDED IN VOLUME 57 OF PLATS, PAGE 54, RECORDS OF SAID COUNTY; TOGETHER WITH

ALL THAT 30 FOOT WIDE RIGHT OF WAY FOR 22^{ND} AVENUE SOUTH, LYING SOUTH OF THE SOUTHERLY RIGHT OF WAY MARGIN OF SOUTH 214^{TH} STREET AND LYING NORTH OF THE NORTHERLY RIGHT OF WAY MARGIN OF SOUTH 216^{TH} STREET; TOGETHER WITH

ALL THAT 5 FOOT WIDE RIGHT OF WAY FOR 20TH AVENUE SOUTH AS DEDICATED BY THE PLAT OF MAYVALE NO. 3, AS RECORDED IN VOLUME 78 OF PLATS, PAGE 55, RECORDS OF SAID COUNTY; TOGETHER WITH

ALL THAT RIGHT OF WAY FOR 20^{TH} PLACE SOUTH, LYING SOUTH OF THE SOUTHERLY RIGHT OF WAY MARGIN OF SOUTH 208^{TH} STREET;

EXCEPT THAT PORTION OF THE SOUTHWEST QUARTER OF SECTION 4 AND THE NORTHWEST QUARTER OF SECTION 9, ALL IN TOWNSHIP 22 NORTH, RANGE 4 EAST, W.M., KING COUNTY, WASHINGTON, DESCRIBED AS FOLLOWS:

BEGINNING AT A MONUMENT IN CASE AT THE NORTHEAST CORNER OF SAID NORTHWEST QUARTER, ALSO BEING THE INTERSECTION OF 24TH AVENUE SOUTH AND SOUTH 208TH STREET;

THENCE NORTH 88° 26' 01" WEST ALONG THE NORTH LINE OF SAID NORTHWEST QUARTER, 30.00 FEET TO THE NORTHERLY EXTENSION OF A LINE THAT IS 30.00 FEET WEST OF AND PARALLEL WITH THE EAST LINE OF SAID NORTHWEST QUARTER (SAID EAST LINE ALSO BEING THE CENTERLINE OF 24TH AVENUE SOUTH), AND THE TRUE POINT OF BEGINNING;

THENCE NORTH 01° 06' 35" EAST ALONG SAID NORTHERLY EXTENSION, 30.00 FEET TO A LINE THAT IS 30.00 FEET NORTH OF AND PARALLEL WITH THE NORTH LINE OF SAID NORTHWEST QUARTER;

THENCE NORTH 88° 26' 01" WEST ALONG SAID PARALLEL LINE, 37.50 FEET TO THE NORTHERLY EXTENSION OF A LINE THAT IS 67.50 FEET WEST OF AND PARALLEL WITH THE EAST LINE OF SAID NORTHWEST QUARTER (SAID EAST LINE ALSO BEING THE CENTERLINE OF 24TH AVENUE SOUTH);

THENCE SOUTH 01° 06' 35" WEST ALONG SAID NORTHERLY EXTENSION AND ALONG SAID PARALLEL LINE, 1751.88 FEET;

THENCE SOUTHERLY ON A CURVE TO THE LEFT WHOSE CENTER BEARS SOUTH 88° 53' 25" EAST, 6049.50 FEET, AN ARC DISTANCE OF 226.75 FEET;

THENCE SOUTH 01° 02' 16" EAST, 255.41 FEET;

THENCE SOUTHERLY ON A CURVE TO THE RIGHT WHOSE CENTER BEARS SOUTH 88° 57' 44" WEST, 5950.50 FEET, AN ARC DISTANCE OF 223.04 FEET TO A LINE THAT IS 49.50 FEET WEST OF AND PARALLEL WITH THE EAST LINE OF SAID NORTHWEST QUARTER (SAID EAST LINE ALSO BEING THE CENTERLINE OF 24TH AVENUE SOUTH);

THENCE SOUTH 01° 06' 35" WEST ALONG SAID PARALLEL LINE, 119.10 FEET;

THENCE SOUTH 46° 25' 19" WEST, 42.84 FEET TO A LINE THAT IS 63.50 FEET NJORTH OF AND PARALLEL WITH THE SOUTH LINE OF SAID NORTHWEST QUARTER (SAID SOUTH LINE ALSO BEING THE CENTERLINE OF SOUTH 216TH STREET);

THENCE NORTH 88° 15' 56" WEST ALONG SAID PARALLEL LINE, 1172.31 FEET;

THENCE NORTH 01° 18' 27" EAST, 2.00 FEET TO A LINE THAT IS 65.50 FEET NORTH OF AND PARALLEL WITH THE SOUTH LINE OF SAID NORTHWEST QUARTER

(SAID SOUTH LINE ALSO BEING THE CENTERLINE OF SOUTH 216TH STREET);

THENCE NORTH 88° 15' 56" WEST ALONG SAID PARALLEL LINE, 1.00 FEET;

THENCE NORTHWESTERLY ON A CURVE TO THE RIGHT WHOSE CENTER BEARS NORTH 01° 44' 04" EAST, 19.50 FEET, AN ARC DISTANCE OF 30.49 FEET;

THENCE NORTH 01° 18' 27" EAST, 17.04 FEET;

THENCE NORTH 88° 41' 33" WEST, 39.36 FEET TO THE WEST LINE OF THE SOUTHEAST QUARTER OF SAID NORTHWEST QUARTER;

THENCE SOUTH 01° 06' 10" WEST ALONG SAID WEST LINE, 71.60 FEET TO A LINE THAT IS 30.00 FEET NORTH OF AND PARALLEL WITH THE SOUTH LINE OF SAID NORTHWEST QUARTER (SAID SOUTH LINE ALSO BEING THE CENTERLINE OF SOUTH 216TH STREET);

THENCE SOUTH 88° 15' 56" EAST ALONG SAID PARALLEL LINE, 1281.85 FEET TO A LINE THAT IS 30.00 FEET WEST OF AND PARALLEL WITH THE EAST LINE OF SAID NORTHWEST QUARTER (SAID EAST LINE ALSO BEING THE CENTERLINE OF 24TH AVENUE SOUTH);

THENCE NORTH 01° 06' 35" EAST ALONG SAID PARALLEL LINE, 2609.79 FEET TO THE TRUE POINT OF BEGINNING.

- Sec. 4. Conditions of right-of-way vacation. The rights-of-way subject to vacation under this ordinance shall be subject to the following conditions:
- (1) The abutting property owner (Port of Seattle) shall be required to compensate the City of Des Moines for vacation of these Class A rights-of-way, pursuant to DMMC 12.12.050(2)(a) and consistent with the terms of the Draft Second Addendum to the First Development Agreement incorporated herein by this reference as Exhibit "B", unless the terms of this agreement are specifically directed to be modified by the City Manager and/or at the direction of the City Council prior to the Port of Seattle and City of Des Moines executing this agreement.
- (2) The purchase of vacated rights-of-way under this ordinance shall include ownership of all inactive and non-

functioning improvements to City streets, including but not limited to, pavement and drainage systems. It is the sole responsibility of the purchaser to remove and properly dispose of these inactive and non-functioning improvements.

- (4) The City Manager is directed to finalize this street vacation ordinance in accordance with the escrow agreement.
- (5) The Port of Seattle shall preserve public access to the public trail located on abutting land owned by the City. The Port shall provide access improvements within the natural open space areas adjacent to the upper critical area buffer associated with Des Moines Creek.
- (6) The Port of Seattle shall contact all utility purveyors serving this site to identify and grant desired easements, if any, for active and permanent utility systems and improvements within property vacated under this ordinance.
- (7) An easement is granted by the City of Des Moines to the Highline Water District and its successors and assigns for the operation, construction, repair, and maintenance of existing underground public water system improvements as constructed across and through the following described property:

THAT PORTION OF THE NORTHWEST QUARTER, SECTION 9, TOWNSHIP 22 NORTH, RANGE 4 EAST, W.M., KING COUNTY, WASHINGTON, INCLUDED WITHIN STRIPS OF LAND DESCRIBED AS FOLLOWS:

THE EASTERLY 20 FEET OF THAT 60 FOOT WIDE RIGHT OF WAY FOR $21^{\rm ST}$ AVENUE SOUTH LYING SOUTH OF THE SOUTHERLY RIGHT OF WAY MARGIN OF SOUTH $212^{\rm TH}$ STREET, AND NORTH OF THE NORTHERLY RIGHT OF WAY MARGIN OF SOUTH $216^{\rm TH}$ STREET, EXCEPT ALL THAT 60 FOOT WIDE RIGHT OF WAY FOR SOUTH $214^{\rm TH}$ STREET; TOGETHER WITH

THE SOUTHERLY 20 FEET OF THAT 60 FOOT WIDE RIGHT OF WAY FOR SOUTH $212^{\rm TH}$ STREET, LYING EAST OF THE EAST MARGIN OF $21^{\rm ST}$ AVENUE SOUTH AND WEST OF THE WESTERLY RIGHT OF WAY MARGIN OF $22^{\rm TH}$ AVENUE SOUTH; TOGETHER WITH

THE EASTERLY 20 FEET OF THAT PORTION OF SOUTH 212^{TH} STREET, LYING WITHIN THE PROJECTION OF THE WEST MARGIN AND CENTERLINE OF 22^{ND} AVENUE SOUTH THROUGH SOUTH 212^{TH} STREET; TOGETHER WITH

THE NORTHERLY 20 FEET OF THAT 60 FOOT WIDE RIGHT OF WAY FOR SOUTH 212^{TH} STREET, LYING EAST OF THE WEST MARGIN OF 22^{ND} AVENUE SOUTH AND WEST OF THE WESTERLY RIGHT OF WAY MARGIN OF 24^{TH} AVENUE SOUTH.

(8) An easement is granted by the City of Des Moines to the Midway Sewer District and its successors and assigns for the operation, construction, repair, and maintenance of existing underground public sewage system improvements as constructed across and through the following described property:

THAT PORTION OF THE NORTHWEST QUARTER, SECTION 9, TOWNSHIP 22 NORTH, RANGE 4 EAST, W.M., KING COUNTY, WASHINGTON, INCLUDED WITHIN STRIPS OF LAND DESCRIBED AS FOLLOWS:

THE WEST 20 FEET OF THAT 30 FOOT WIDE RIGHT OF WAY FOR 20TH AVENUE SOUTH LYING SOUTH OF THE EAST-WEST CENTERLINE OF THE SOUTHEAST QUARTER OF THE NORTHWEST QUARTER OF SAID SECTION (CENTERLINE OF SOUTH 214TH STREET AND ITS WESTERLY EXTENSION), AND NORTH OF THE NORTHERLY RIGHT OF WAY MARGIN OF SOUTH 216TH STREET; TOGETHER WITH

THE EAST 20 FEET OF THE WEST 40 FEET OF THAT 60 FOOT WIDE RIGHT OF WAY FOR 20TH AVENUE SOUTH LYING SOUTH OF THE EASTERLY EXTENSION OF THE NORTH LINE OF KING COUNTY SHORT PLAT NO. 978038, AS RECORDED UNDER RECORDING NO. 8008270717, AND NORTHERLY OF THE EAST-WEST CENTERLINE OF THE SOUTHEAST QUARTER OF THE NORTHWEST QUARTER OF SAID SECTION (CENTERLINE OF SOUTH 214TH STREET AND ITS WESTERLY EXTENSION); TOGETHER WITH

THE WEST 20 FEET OF THAT 30 FOOT WIDE RIGHT OF WAY FOR 20TH AVENUE SOUTH LYING NORTH OF THE EASTERLY EXTENSION OF THE NORTH LINE OF KING COUNTY SHORT PLAT NO. 978038, AS RECORDED UNDER RECORDING NO. 8008270717, AND SOUTH OF

THE SOUTHERLY RIGHT OF WAY MARGIN OF SOUTH 212TH STREET; TOGETHER WITH

THE EAST 20 FEET OF THE WEST 40 FEET OF THAT 60 FOOT WIDE RIGHT OF WAY FOR 22ND AVENUE SOUTH LYING SOUTH OF THE WESTERLY EXTENSION OF THE NORTH LINE OF THE PLAT OF LINDA LOU, AS RECORDED IN VOLUME 57 OF PLATS, PAGE 54, RECORDS OF SAID COUNTY, AND NORTH OF THE NORTHERLY RIGHT OF WAY OF SOUTH 214TH STREET; TOGETHER WITH

THE EAST 20 FEET OF THAT 30 FOOT WIDE RIGHT OF WAY FOR 22^{ND} AVENUE SOUTH LYING SOUTH OF THE SOUTHERLY RIGHT OF WAY MARGIN OF SOUTH 212^{TH} STREET, AND NORTHERLY OF THE WESTERLY EXTENSION OF THE NORTH LINE OF THE PLAT OF LINDA LOU, AS RECORDED IN VOLUME 57 OF PLATS, PAGE 54, RECORDS OF SAID COUNTY; TOGETHER WITH

THE NORTH 20 FEET OF THAT 30 FOOT WIDE RIGHT OF WAY FOR SOUTH 214^{TH} STREET LYING EAST OF THE SOUTHERLY EXTENSION OF THE EAST LINE OF LOT 7, PLAT OF LINDA LOU AS RECORDED IN VOLUME 57 OF PLATS, PAGE 54, RECORDS OF SAID COUNTY, AND WEST OF THE WESTERLY RIGHT OF WAY MARGIN OF 24^{TH} AVENUE SOUTH; TOGETHER WITH

THE NORTHERLY 20 FEET OF THE SOUTHERLY 40 FEET OF THAT 60 FOOT WIDE RIGHT OF WAY FOR SOUTH 214TH STREET LYING EAST OF THE WESTERLY RIGHT OF WAY MARGIN OF 22ND AVENUE SOUTH, AND WEST OF THE SOUTHERLY EXTENSION OF THE EAST LINE OF LOT 7, PLAT OF LINDA LOU AS RECORDED IN VOLUME 57 OF PLATS, PAGE 54, RECORDS OF SAID COUNTY; TOGETHER WITH

THE NORTH 20 FEET OF THE SOUTH 30 FEET OF THAT 60 FOOT WIDE RIGHT OF WAY FOR SOUTH 212^{TH} STREET, LYING WEST OF THE RIGHT OF WAY CENTERLINE OF 22^{ND} AVENUE SOUTH, AND EAST OF THE NORTH-SOUTH CENTERLINE OF SAID NORTHWEST QUARTER (CENTERLINE OF 20^{TH} AVENUE SOUTH).

Sec. 5. Severability-Construction.

(1) If a section, subsection, paragraph, sentence, clause, or phrase of this ordinance is declared unconstitutional or invalid for any reason by any court of

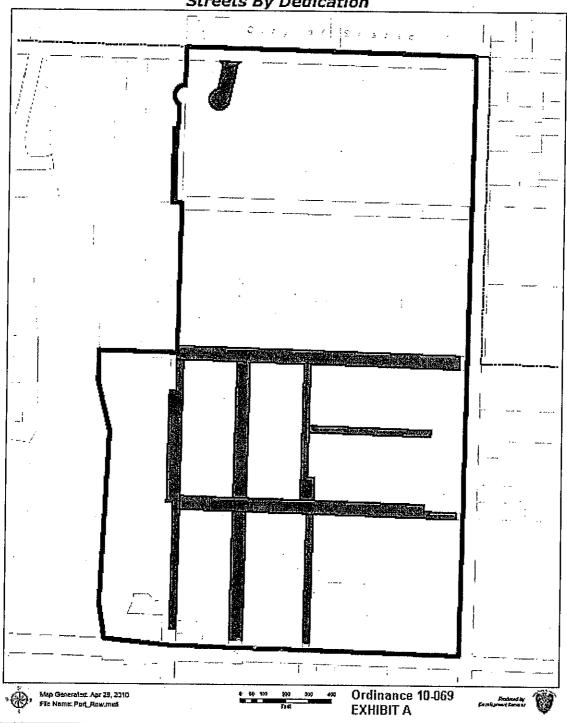
competent jurisdiction, such decision shall not affect the validity of the remaining portions of this ordinance.

- (2) If the provisions of this ordinance are found to be inconsistent with other provisions of the Des Moines Municipal Code, this ordinance is deemed to control.
- Upon satisfactory compliance Sec. 6. Recordation. with Section 4 (4) of this ordinance, the City Clerk shall cause a certified copy of this ordinance to be recorded in the records of the King County Recorder.
- Sec. 7. Effective date. This ordinance shall take effect and be in full force thirty (30) days after its approval, and publication in accordance with law.

passage, approvar, and pub	TICACIO	.1 111 000	Ji ddiloo "IIoi.	
passed by the City thisth day ofauthentication thereof thi	Council	of the , 2010 day of	City of Des and sign	Moines ned in 2010.
		· · ·	мачо	R
APPROVED AS TO FORM:				·
City Attorney		•		
ATTEST:				
City Clerk				
Published:				

Effective Date:

Des Moines Creek Business Park Streets By Dedication



SECOND ADDENDUM TO THE FIRST DEVELOPMENT AGREEMENT REGARDING COMPENSATION FOR DEDICATED AND DEEDED RIGHTS OF WAY AND PURCHASE OF RIGHT OF WAY FRONTAGE

City of Des Moines Ordinance 10-070 (Surplus of Deeded Right of way) **EXHIBIT II**

PLANNING, BUILDING, PUBLIC WORKS 05/14/2010

DRAFT ORDINANCE NO. 10-070

AN ORDINANCE OF THE CITY OF DES MOINES, WASHINGTON, repealing Ordinance No. 1429 and declaring certain City property located within the Port of Seattle "Buy-Out" area commonly known as portions of South 208th Street, South 210th Street, and 20th Avenue South as surplus to the needs of the City and authorizing the sale of these properties to the Port of Seattle, subject to the applicant's compliance with requirements set forth herein.

WHEREAS, the Port of Seattle has filed a petition to vacate all City-controlled streets and rights-of-way within a specific territory which have been acquired by the Port of Seattle for purposes related to Sea-Tac International Airport and aircraft noise mitigation, and

WHEREAS, City staff researched the origin of City streets requested to be vacated and determined that some streets are not dedicated as public rights-of-way, but rather are deeded property for public street purposes, and

WHEREAS, the Port of Seattle has been notified of the disposition of ownership of these streets and it desires to purchase these deeded properties as well as vacate the remaining City-controlled streets determined to be public rights-of-way, and

WHEREAS, a Development Agreement between the Port of Seattle and City of Des Moines (the First Development Agreement) executed on July 11, 2005 contemplates the acquisition of public streets to provide for future redevelopment of property in the Port of Seattle "Buy-Out" area, and

WHEREAS, no apparent municipal use of the said public streets continues to exist, but the Port has reason to convert the rights-of-way for Business Park commercial development purposes, and

WHEREAS, the Midway Sewer District and the Highline Water District have existing facilities in portions of the city owned streets requested to be surplussed which will continue to provide service to other properties and require easements to be granted to allow for their continued use, and

WHEREAS, RCW 39.33.010 specifies, "The state or any municipality or any political subdivision thereof, may sell, transfer, exchange, lease or otherwise dispose of any property, real or personal, or property rights, including but not limited to the title to real property, to the state or any municipality or any political subdivision thereof, or the federal government, on such terms and conditions as may be mutually agreed upon by the proper authorities of the state and/or the subdivisions concerned," and

WHEREAS, the City of Des Moines and the Port of Seattle are political subdivisions of the State and as such are eligible to transfer and sell properties to each other pursuant to RCW 39.33.010, and

WHEREAS, RCW 39.33.020 states that the City of Des Moines must hold a public hearing to provide public notice prior to disposing of surplus property having an estimated value greater than fifty thousand dollars, and

WHEREAS, The City Council conducted a public hearing on February 14, 2008 and provided for public testimony regarding the declaration to surplus public property and the sale of said property to the Port of Seattle, and

WHEREAS, notice of the public hearing was given in accordance with RCW 39.33.020 including a news release to printed and electronic media, providing a description of the future intended use of said property declared surplus, and providing notice within at least ten (10) days but no greater than twenty-five (25) days prior to the hearing, and

WHEREAS, the City Council of the City of Des Moines passed this Ordinance to a second reading on February 28, 2008, and

WHEREAS, the City Council continued the second reading of this ordinance to March 6, 2008, and

WHEREAS, no objections to surplus the public properties in question or sell these properties to the Port of Seattle were filed by any abutting property owners prior to the hearing, and the Council finds that no person has demonstrated special injury due to substantial impairment of access to such person's property, and

WHEREAS, the Council voted to adopt Ordinance No. 1429 on February 28, 2008 subject to certain conditions of approval, and

WHEREAS, progress toward completing conditions of approval related to Ordinance 1429 has been achieved, but full and complete satisfaction of these conditions is contingent upon release of funds for compensation of surplussed property described herein and the execution of deeds to transfer said property, and

WHEREAS, since the passage of Ordinance No. 1429, the City of Des Moines and Port of Seattle have developed an alternate legal description that integrates better with recent efforts by the City to expand and improve right-of-way for South 216th Street and 24th Avenue South adjacent to Port of Seattle property, and

WHEREAS, supplemental title research since the passage of 1429 has also resulted in some corrections to the descriptions of property requested to be surplussed, and

WHEREAS, a new public hearing is required modify Ordinance No. 1429, and

WHEREAS, public noticing requirements related to surpassing of public property under RCW 39.33.020 have been completed, and

WHEREAS, the Council finds that there is no public need sufficient to maintain City ownership of the streets legally described herein and as depicted on the map marked Exhibit "A" to this ordinance and it is in the public interest to surplus these properties and sell them to the Port of Seattle to allow for redevelopment for Business Park purposes subject to the conditions of approval contained herein; now therefore,

THE CITY COUNCIL OF THE CITY OF DES MOINES ORDAINS AS FOLLOWS:

Sec. 1. Findings adopted. Based on the evidence presented, the City Council adopts the following findings of fact:

(1) The public properties which are the subject of this ordinance consist of strips of property used for street purposes (South $208^{\rm th}$ Street, South $210^{\rm th}$ Street, and

Version 2.6 (092310) Page 26

- 20th Avenue South) that are located within the "Buy-Out" area which is geographically bounded on the north by the Des Moines city limits, on the east by 24th Avenue South, on the south by South 216th Street, and on the west by the SR-509 right-of-way and property largely consisting of Des Moines Creek and its associated slopes and open spaces.
- (2) The public properties which are the subject of this ordinance are improved for transportation purposes, have previously been opened for transportation purposes, and are not subject to vacation by operation of law under the Laws of 1889-90.
- (3) City ownership of the public properties which are the subject of this ordinance is not necessary for present and future use by public utilities because present and future needs for use by public utilities can and will be met by appropriate easements retained by the City or granted by the Port of Seattle which owns property abutting the properties proposed for surplus.
- (4) The public properties which are the subject of this ordinance are surplus to the present and future needs of the citizens of the City of Des Moines for transportation purposes, and it is in the public interest to sell these properties and allow them to be aggregated with surrounding properties owned by the Port of Seattle to provide for future redevelopment for Business Park use which in turn will provide for a diversification of and an increase to City tax base.
- (5) Modifying Ordinance No. 1429 to improve the legal description of property requested to be surplussed with respect to future street work related to South $216^{\rm th}$ Street and $24^{\rm th}$ Avenue South and to reflect updated title information is necessary and in the public interest.
- Sec. 2. Repealer. Sections 1 through 6 of Ordinance No. 1429 (uncodified) are each repealed.
- Sec. 3. Surplus and Sale of Public Property. Subject to the requirements set forth in this ordinance, the following legally described public properties as depicted on the attached map entitled Exhibit "A" are declared surplus:

THAT PORTION OF THE SOUTHWEST QUARTER, SECTION 4, TOWNSHIP 22 NORTH, RANGE 4 EAST, W.M., KING COUNTY, INCLUDED WITHIN A STRIP OF LAND DESCRIBED AS FOLLOWS:

ALL THAT 30 FOOT WIDE RIGHT OF WAY FOR THE NORTH HALF OF SOUTH 208TH STREET, LYING WEST OF A LINE THAT IS 30.00 FEET WEST OF AND PARALLEL WITH THE EAST LINE OF THE NORTHWEST QUARTER OF SECTION 9, TOWNSHIP 22 NORTH, RANGE 4 EAST, W.M. AND ITS NORTHERLY EXTENSION (SAID EAST LINE ALSO BEING THE CENTERLINE OF 24TH AVENUE SOUTH) AND LYING EAST OF THE NORTH-SOUTH CENTERLINE OF SAID SOUTHWEST QUARTER; TOGETHER WITH

THAT PORTION OF THE NORTHWEST QUARTER, SECTION 9, TOWNSHIP 22 NORTH, RANGE 4 EAST, W.M., KING COUNTY, WASHINGTON, INCLUDED WITHIN STRIPS OF LAND DESCRIBED AS FOLLOWS:

ALL THAT 30 FOOT WIDE RIGHT OF WAY FOR THE SOUTH HALF OF SOUTH 208TH STREET, LYING WEST OF A LINE THAT IS 30.00 FEET WEST OF AND PARALLEL WITH THE EAST LINE OF SAID NORTHWEST QUARTER AND ITS NORTHERLY EXTENSION (SAID EAST LINE ALSO BEING THE CENTERLINE OF 24TH AVENUE SOUTH) AND LYING EAST OF THE NORTH-SOUTH CENTERLINE OF SAID NORTHWEST QUARTER; TOGETHER WITH

ALL THAT 60 FOOT WIDE RIGHT OF WAY FOR SOUTH 210^{TH} STREET, LYING WEST OF THE WESTERLY RIGHT OF WAY MARGIN OF 24^{TH} AVENUE SOUTH AND LYING EAST OF THE NORTH-SOUTH CENTERLINE OF SAID NORTHWEST QUARTER; TOGETHER WITH

ALL THAT RIGHT OF WAY FOR 20TH AVENUE SOUTH CONVEYED TO KING COUNTY BY DEED RECORDED UNDER RECORDING NO. 5441946, RECORDS OF SAID COUNTY;

EXCEPT THAT PORTION OF THE SOUTHWEST QUARTER OF SECTION 4 AND THE NORTHWEST QUARTER OF SECTION 9, ALL IN TOWNSHIP 22 NORTH, RANGE 4 EAST, W.M., KING COUNTY, WASHINGTON, DESCRIBED AS FOLLOWS:

BEGINNING AT A MONUMENT IN CASE AT THE NORTHEAST CORNER OF SAID NORTHWEST QUARTER, ALSO BEING THE INTERSECTION OF 24TH AVENUE SOUTH AND SOUTH 208TH STREET;

THENCE NORTH 88° 26' 01" WEST ALONG THE NORTH LINE OF SAID NORTHWEST QUARTER, 30.00 FEET TO THE NORTHERLY EXTENSION OF A LINE THAT IS 30.00 FEET WEST OF AND PARALLEL WITH THE EAST LINE OF SAID NORTHWEST QUARTER (SAID EAST LINE ALSO BEING THE CENTERLINE OF 24TH AVENUE SOUTH), AND THE TRUE POINT OF BEGINNING;

THENCE NORTH 01° 06' 35" EAST ALONG SAID NORTHERLY EXTENSION, 30.00 FEET TO A LINE THAT IS 30.00 FEET NORTH OF AND PARALLEL WITH THE NORTH LINE OF SAID NORTHWEST QUARTER;

THENCE NORTH 88° 26' 01" WEST ALONG SAID PARALLEL LINE, 37.50 FEET TO THE NORTHERLY EXTENSION OF A LINE THAT IS 67.50 FEET WEST OF AND PARALLEL WITH THE EAST LINE OF SAID NORTHWEST QUARTER (SAID EAST LINE ALSO BEING THE CENTERLINE OF 24TH AVENUE SOUTH);

THENCE SOUTH 01° 06' 35" WEST ALONG SAID NORTHERLY EXTENSION AND ALONG SAID PARALLEL LINE, 1751.88 FEET;

THENCE SOUTHERLY ON A CURVE TO THE LEFT WHOSE CENTER BEARS SOUTH 88° 53' 25" EAST, 6049.50 FEET, AN ARC DISTANCE OF 226.75 FEET;

THENCE SOUTH 01° 02' 16" EAST, 255.41 FEET;

THENCE SOUTHERLY ON A CURVE TO THE RIGHT WHOSE CENTER BEARS SOUTH 88° 57' 44" WEST, 5950.50 FEET, AN ARC DISTANCE OF 223.04 FEET TO A LINE THAT IS 49.50 FEET WEST OF AND PARALLEL WITH THE EAST LINE OF SAID NORTHWEST QUARTER (SAID EAST LINE ALSO BEING THE CENTERLINE OF 24TH AVENUE SOUTH);

THENCE SOUTH 01° 06' 35" WEST ALONG SAID PARALLEL LINE, 119.10 FEET;

THENCE SOUTH 46° 25' 19" WEST, 42.84 FEET TO A LINE THAT IS 63.50 FEET NORTH OF AND PARALLEL WITH THE SOUTH LINE OF SAID NORTHWEST QUARTER (SAID SOUTH LINE ALSO BEING THE CENTERLINE OF SOUTH 216TH STREET);

THENCE NORTH 88° 15' 56" WEST ALONG SAID PARALLEL LINE, 1172.31 FEET;

THENCE NORTH 01° 18' 27" EAST, 2.00 FEET TO A LINE THAT IS 65.50 FEET NORTH OF AND PARALLEL WITH THE SOUTH LINE OF SAID NORTHWEST QUARTER

(SAID SOUTH LINE ALSO BEING THE CENTERLINE OF SOUTH 216TH STREET);

THENCE NORTH 88° 15' 56" WEST ALONG SAID PARALLEL LINE, 1.00 FEET;

THENCE NORTHWESTERLY ON A CURVE TO THE RIGHT WHOSE CENTER BEARS NORTH 01° 44' 04" EAST, 19.50 FEET, AN ARC DISTANCE OF 30.49 FEET;

THENCE NORTH 01° 18' 27" EAST, 17.04 FEET;

THENCE NORTH 88° 41' 33" WEST, 39.36 FEET TO THE WEST LINE OF THE SOUTHEAST QUARTER OF SAID NORTHWEST QUARTER;

THENCE SOUTH 01° 06' 10" WEST ALONG SAID WEST LINE, 71.60 FEET TO A LINE THAT IS 30.00 FEET NORTH OF AND PARALLEL WITH THE SOUTH LINE OF SAID NORTHWEST QUARTER (SAID SOUTH LINE ALSO BEING THE CENTERLINE OF SOUTH 216TH STREET);

THENCE SOUTH 88° 15' 56" EAST ALONG SAID PARALLEL LINE, 1281.85 FEET TO A LINE THAT IS 30.00 FEET WEST OF AND PARALLEL WITH THE EAST LINE OF SAID NORTHWEST QUARTER (SAID EAST LINE ALSO BEING THE CENTERLINE OF 24TH AVENUE SOUTH);

THENCE NORTH 01° 06' 35" EAST ALONG SAID PARALLEL LINE, 2609.79 FEET TO THE TRUE POINT OF BEGINNING.

- Sec. 4. Conditions of surplus and sale of public property. The public properties subject to surplus and sale under this ordinance shall be subject to the following conditions:
- of Des Moines for the strips of real public properties legally described in this ordinance consistent with the terms of the Draft Second Addendum to the First Development Agreement incorporated herein by this reference as Exhibit "B", unless the terms of this agreement are specifically directed to be modified by the City Manager and/or at the direction of the City Council prior to the Port of Seattle and City of Des Moines executing this agreement.

- (2) The purchase of surplus public property under this ordinance shall include ownership of all inactive and non-functioning improvements to city streets, including but not limited to, pavement and drainage systems. It is the sole responsibility of the purchaser to remove and properly dispose of these inactive and non-functioning improvements.
- (3) The City Manager is directed to finalize this property surplus ordinance in accordance with the escrow agreement.
- (4) The Port of Seattle shall preserve public access to the public trail located on abutting land owned by the City. The Port shall provide access improvements within the natural open space areas adjacent to the upper critical area buffer associated with Des Moines Creek.
- (5) The Port of Seattle shall contact all utility purveyors serving this site to identify and grant desired easements, if any, for active and permanent utility systems and improvements within property vacated under this ordinance.
- (6) An easement is granted by the City of Des Moines to the Highline Water District and its successors and assigns for the operation, construction, repair, and maintenance of existing underground public water system improvements as constructed across and through the following described property:

THAT PORTION OF THE SOUTHWEST QUARTER, SECTION 4, TOWNSHIP 22 NORTH, RANGE 4 EAST, W.M., KING COUNTY, INCLUDED WITHIN A STRIP OF LAND DESCRIBED AS FOLLOWS:

THE NORTHERLY 20 FEET OF THE NORTH HALF OF THAT 60 FOOT WIDE RIGHT OF WAY FOR SOUTH 208TH STREET LYING WEST OF THE WESTERLY RIGHT OF WAY MARGIN OF 24TH AVENUE SOUTH AND EASTERLY OF THE SOUTHERLY EXTENSION OF THE WEST LINE OF THE EAST 70 FEET OF LOT 9, PLAT OF MAYVALE NO. 2, AS RECORDED IN VOLUME 77 OF PLATS, PAGE 19, RECORDS OF SAID COUNTY.

(7) An easement is granted by the City of Des Moines to the Midway Sewer District and its successors and assigns for the operation, construction, repair, and maintenance of existing underground public water system improvements as constructed across and through the following described property:

THAT PORTION OF THE SOUTHWEST QUARTER, SECTION 4, TOWNSHIP 22 NORTH, RANGE 4 EAST AND THE NORTHWEST QUARTER, SECTION 9, TOWNSHIP 22 NORTH, RANGE 4 EAST, W.M., KING COUNTY, INCLUDED WITHIN SIRIPS OF LAND DESCRIBED AS FOLLOWS:

THE SOUTH 20 FEET OF THE NORTH 40 FEET OF THAT 60 FOOT WIDE RIGHT OF WAY FOR SOUTH $208^{\rm TH}$ STREET, LYING WEST OF THE NORTHERLY EXTENSION OF THE WESTERLY RIGHT OF WAY MARGIN OF $24^{\rm TH}$ AVENUE SOUTH AND EASTERLY OF THE SOUTHERLY EXTENSION OF THE WEST RIGHT OF WAY MARGIN OF $22^{\rm ND}$ AVENUE SOUTH; TOGETHER WITH

THE NORTH 25 FEET OF THE SOUTH 30 OF THAT 60 FOOT WIDE RIGHT OF WAY FOR SOUTH 208^{TH} STREET, LYING EASTERLY OF THE SOUTHERLY EXTENSION OF THE WEST RIGHT OF WAY MARGIN OF 22^{ND} AVENUE SOUTH AND EAST OF THE NORTHERLY EXTENSION OF THE EASTERLY RIGHT OF WAY MARGIN OF 21^{ST} AVENUE SOUTH; TOGETHER WITH

THE SOUTH 10 FEET OF THE NORTH 30 FEET OF THAT 60 FOOT WIDE RIGHT OF WAY FOR SOUTH 208TH STREET, LYING WEST OF THE NORTHERLY EXTENSION OF THE EASTERLY RIGHT OF WAY MARGIN OF 21ST AVENUE SOUTH AND EASTERLY OF THE SOUTHERLY EXTENSION OF THE WEST LINE OF THE EAST 70 FEET OF LOT 9, PLAT OF MAYVALE NO. 2, AS RECORDED IN VOLUME 77 OF PLATS, PAGE 19, RECORDS OF SAID COUNTY; TOGETHER WITH

THE NORTH 10 FEET OF THE SOUTH 30 FEET OF THAT 60 FOOT WIDE RIGHT OF WAY FOR SOUTH $208^{\rm TH}$ STREET, LYING WEST OF THE NORTHERLY EXTENSION OF THE EASTERLY RIGHT OF WAY MARGIN OF $21^{\rm ST}$ AVENUE SOUTH AND EASTERLY OF THE WEST LINE OF THE NORTHEAST QUARTER OF THE NORTHWEST QUARTER OF SAID SECTION 9.

Sec. 5. Severability - Construction.

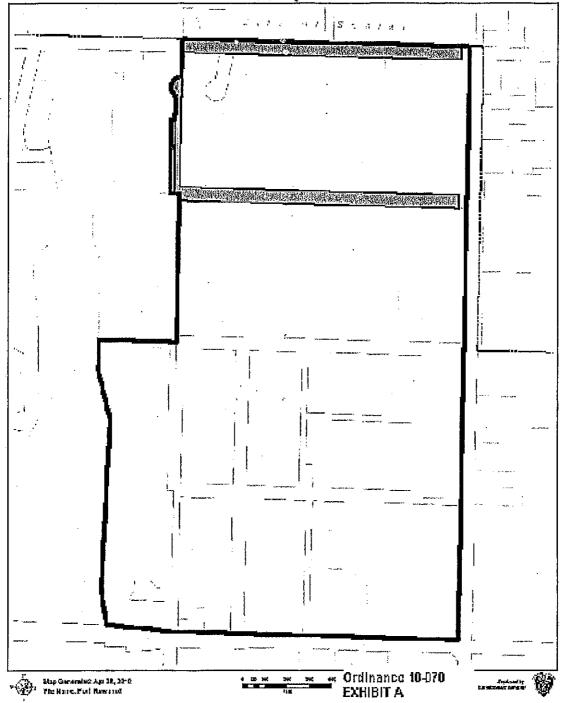
(1) If a section, subsection, paragraph, sentence, clause, or phrase of this ordinance is declared unconstitutional or invalid for any reason by any court of competent jurisdiction, such decision shall not affect the validity of the remaining portions of this ordinance.

Version 2.6 (092310) Page 32

(2) If the provisions be inconsistent with other Municipal Code, this ordinance	provisions	of the De	s Moines
Sec. 6. Recordation with section 4(4) of this Coause a certified copy of the records of the King Count	ordinance, th his Ordinanc	he City Cle	erk shall
Sec. 7. Effective take effect and be in full f passage, approval, and public	orce thirty	(30) days	after its
PASSED BY the City Cothisth day ofauthentication thereof this	uncil of the , 201 th day of	e City of Do	es Moines gned in _, 2010.
		мачо	R
APPROVED AS TO FORM:			
City Attorney		·	
ATTEST:			
City Clerk	·		
Published:			

Effective Date:_

Des Moines Creek Business Park Streets By Deed



SECOND ADDENDUM TO THE FIRST DEVELOPMENT AGREEMENT REGARDING COMPENSATION FOR DEDICATED AND DEEDED RIGHTS OF WAY AND PURCHASE OF RIGHT OF WAY FRONTAGE

Port of Seattle
Statutory Warranty Deed
EXHIBIT III

After Recording, Return to:

CITY OF DES MOINES ATTN: CITY ATTORNEY 21630 11th Avenue South, Suite C Des Moines, WA 98198-6398

STATUTORY WARRANTY DEED

Grantor: Grantee: Abbreviated Legal: Tax Parcel Nos.:	•	1 NW ¼, 09-22-04 .0225, 515360-0165, 092204-9262, .9009, 232380-0075, 432520-0005,
Project Parcel No:	092204 -9108, 525120 68	-0010
THE GRANTOR, P	ort of Seattle, a Washin	ngton municipal corporation, for and
in consideration of Ten Doll	ars and other good and	valuable consideration in hand paid,
conveys and warrants to the	City of Des Moines, a	Washington municipal corporation,
for the use of the public, the	real property described	and attached hereto as Exhibit A and
illustrated and attached he	reto as Exhibit A-1,	situated in City of Des Moines,
Washington.		
Subject to the followi	ng exclusions from war	ranty:
All easements and	encumbrances recorde	d in the records of King County,
Washington, including the ea	sements and encumbra	nces identified in the attached Exhibit
В		
DATED this	day of	, 20 <u>10</u> .
		PORT OF SEATTLE A Municipal Corporation
	• .	By: Tay Yoshitani, Chief Executive
Officer		At the direction of the Port Commissioners, Port of Seattle taken at an open public meeting on theday of , 2010.

APPROVED as to form only: Soojin Kim, Senior Port Counsel Port of Seattle State of Washington) ss. County of King This instrument was acknowledged before me on _ Yoshitani, as the Chief Executive Officer for the Port of Seattle, a municipal corporation, on behalf of said corporation. Notary Public in and for the State of Washington, residing at _____ Commission Expires: [Seal] ACCEPTED BY: CITY OF DES MOINES A Municipal Corporation Anthony A. Piasecki, City Manager Date At the direction of the Des Moines City Council taken at open public meeting the day of , 2010. **APPROVED** as to form only:

Date

Pat Bosmans, City Attorney

EXHIBIT A

PORT OF SEATTLE

Tax Parcel No.: 232380-0085, 515360-0225, 515360-0165, 092204-9262, 092204-9263, 092204-9009, 232380-0075, 432520-0005, 092204-9108, 525120-0010

RIGHT OF WAY TAKE

THAT PORTION OF THE SOUTHWEST QUARTER OF SECTION 4 AND THE NORTHWEST QUARTER OF SECTION 9, ALL IN TOWNSHIP 22 NORTH, RANGE 4 EAST, W.M., KING COUNTY, WASHINGTON, DESCRIBED AS FOLLOWS:

BEGINNING AT A MONUMENT IN CASE AT THE NORTHEAST CORNER OF SAID NORTHWEST QUARTER, ALSO BEING THE INTERSECTION OF 24TH AVENUE SOUTH AND SOUTH 208TH STREET:

THENCE NORTH 88° 26' 01" WEST ALONG THE NORTH LINE OF SAID NORTHWEST QUARTER, 30.00 FEET TO THE NORTHERLY EXTENSION OF A LINE THAT IS 30.00 FEET WEST OF AND PARALLEL WITH THE EAST LINE OF SAID NORTHWEST QUARTER (SAID EAST LINE ALSO BEING THE CENTERLINE OF 24TH AVENUE SOUTH), AND THE TRUE POINT OF BEGINNING;

THENCE NORTH 01° 06' 35" EAST ALONG SAID NORTHERLY EXTENSION, 30.00 FEET TO A LINE THAT IS 30.00 FEET NORTH OF AND PARALLEL WITH THE NORTH LINE OF SAID NORTHWEST QUARTER;

THENCE NORTH 88° 26' 01" WEST ALONG SAID PARALLEL LINE, 37.50 FEET TO THE NORTHERLY EXTENSION OF A LINE THAT IS 67.50 FEET WEST OF AND PARALLEL WITH THE EAST LINE OF SAID NORTHWEST QUARTER (SAID EAST LINE ALSO BEING THE CENTERLINE OF 24TH AVENUE SOUTH);

THENCE SOUTH 01° 06' 35" WEST ALONG SAID NORTHERLY EXTENSION AND ALONG SAID PARALLEL LINE, 1751.88 FEET;

THENCE SOUTHERLY ON A CURVE TO THE LEFT WHOSE CENTER BEARS SOUTH 88° 53' 25" EAST, 6049.50 FEET, AN ARC DISTANCE OF 226.75 FEET:

THENCE SOUTH 01° 02' 16" EAST, 255.41 FEET;

THENCE SOUTHERLY ON A CURVE TO THE RIGHT WHOSE CENTER BEARS SOUTH 88° 57' 44" WEST, 5950.50 FEET, AN ARC DISTANCE OF 223.04 FEET TO A LINE THAT IS 49.50 FEET WEST OF AND PARALLEL WITH THE EAST LINE OF SAID NORTHWEST QUARTER (SAID EAST LINE ALSO BEING THE CENTERLINE OF 24TH AVENUE SOUTH);

THENCE SOUTH 01° 06' 35" WEST ALONG SAID PARALLEL LINE, 119.10 FEET:

THENCE SOUTH 46° 26' 19" WEST, 42.84 FEET TO A LINE THAT IS 63.50 FEET NORTH OF AND PARALLEL WITH THE SOUTH LINE OF SAID NORTHWEST QUARTER (SAID SOUTH LINE ALSO BEING THE CENTERLINE OF SOUTH 210TH STREET);

THENCE NORTH 88° 15' 56" WEST ALONG SAID PARALLEL LINE, 1172,31 FEET;

Port row - 68,doc

Page 1 of 4

KPG

TACOMA: SEATTLE

THENCE NORTH 01° 18' 27" EAST, 2.00 FEET TO A LINE THAT IS 05.50 FEET NORTH OF AND PARALLEL WITH THE SOUTH LINE OF SAID NORTHWEST QUARTER (SAID SOUTH LINE ALSO BEING THE CENTERLINE OF SOUTH 216TH STREET);

THENCE NORTH 88° 15' 56" WEST ALONG SAID PARALLEL LINE, 1.00 FEET;

THENCE NORTHWESTERLY ON A CURVE TO THE RIGHT WHOSE CENTER BEARS NORTH 01° 44' 04" EAST, 19.50 FEET, AN ARC DISTANCE OF 30.49 FEET;

THENCE NORTH 01° 18' 27" EAST, 17.04 FEET;

THENCE NORTH 88° 41'33" WEST, 39.36 FEET TO THE WEST LINE OF THE SOUTHEAST QUARTER OF SAID NORTHWEST QUARTER:

THENCE SOUTH 01° 06' 10" WEST ALONG SAID WEST LINE, 71.60 FEET TO POINT "A", SAID POINT "A" ON A LINE THAT IS 30.00 FEET NORTH OF AND PARALLEL WITH THE SOUTH LINE OF SAID NORTHWEST QUARTER (SAID SOUTH LINE ALSO BEING THE CENTERLINE OF SOUTH 216TH STREET):

THENCE SOUTH 88° 15' 56" EAST ALONG SAID PARALLEL LINE, 1201,85 FEET TO A LINE THAT IS 30.00 FEET WEST OF AND PARALLEL WITH THE EAST LINE OF SAID NORTHWEST QUARTER (SAID EAST LINE ALSO BEING THE CENTERLINE OF 24TH AVENUE SOUTH);

THENCE NORTH 01° 06' 35" EAST ALONG SAID PARALLEL LINE, 2609.79 FEET TO THE TRUE POINT OF BEGINNING.

CONTAINING 133,743 SQUARE FEET, MORE OR LESS.

TOGETHER WITH THAT PORTION OF THE NORTHWEST QUARTER OF SECTION 9, TOWNSHIP 22 NORTH, RANGE 4 EAST, W.M., IN KING COUNTY, WASHINGTON, DESCRIBED AS FOLLOWS:

BEGINNING AT SAID POINT "A";

THENCE NORTH 88° 15' 56" WEST ALONG A LINE THAT IS 30.00 FEET NORTH OF AND PARALLEL WITH THE SOUTH LINE OF SAID NORTHWEST QUARTER (SAID SOUTH LINE ALSO BEING THE CENTERLINE OF SOUTH 216TH STREET), 30.00 FEET TO THE TRUE POINT OF BEGINNING;

THENCE NORTH 83° 48' 36" WEST ALONG THAT CERTAIN LINE AS DESCRIBED IN DEED RECORDED UNDER RECORDING NUMBER 7201180290, RECORDS OF KING COUNTY, WASHINGTON AND ALONG THAT CERTAIN LINE AS DESCRIBED IN EXHIBIT "A" OF STIPULATED JUDGMENT AND DECREE OF APPROPRIATION AS TO ITEM NO. 3, KING COUNTY SUPERIOR COURT CAUSE NUMBER 753046, A DISTANCE OF 257.45 FEET TO AN ANGLE POINT IN SAID LINE AS DESCRIBED IN SAID EXHIBIT "A";

THENCE NORTH 10° 57' 47" WEST ALONG SAID LINE AS DESCRIBED IN SAID EXHIBIT "A", A DISTANCE OF 1.54 FEET TO A LINE THAT IS 51.50 FEET NORTH OF AND PARALLEL WITH THE SOUTH LINE OF SAID NORTHWEST QUARTER (SAID SOUTH LINE ALSO BEING THE CENTERLINE OF SOUTH 216TH STREET);

THENCE SOUTH 88° 15' 56" EAST ALONG SAID PARALLEL LINE, 241.31 FEET;

Port row - 68.doc

Pago 2 of 4

KPG

TACOMA: SEATTLE

THENCE NORTH 01° 18' 27" EAST, 2.00 FEET TO A LINE THAT IS 63.50 FEET NORTH OF AND PARALLEL WITH THE SOUTH LINE OF SAID NORTHWEST QUARTER (SAID SOUTH LINE ALSO BEING THE CENTERLINE OF SOUTH 216TH STREET);

THENCE SOUTH 88° 16' 56" EAST ALONG SAID PARALLEL LINE, 1.00 FEET;

THENCE NORTHEASTERLY ON A CURVE TO THE LEFT WHOSE CENTER BEARS NORTH 01° 44' 04" EAST, 19.50 FEET, AN ARC DISTANCE OF 16.18 FEET TO A LINE THAT IS 30.00 FEET WEST OF AND PARALLEL WITH THE WEST LINE OF THE SOUTHEAST QUARTER OF SAID NORTHWEST QUARTER;

THENCE SOUTH 01° 06' 10" WEST ALONG SAID PARALLEL LINE, 29.84 FEET TO THE TRUE POINT OF BEGINNING.

CONTAINING 3,009 SQUARE FEET, MORE OR LESS.

EXCEPT THAT PORTION OF THE SOUTHWEST QUARTER, SECTION 4, TOWNSHIP 22 NORTH, RANGE 4 EAST, W.M., KING COUNTY, INCLUDED WITHIN A STRIP OF LAND DESCRIBED AS FOLLOWS:

ALL THAT 30 FOOT WIDE RIGHT OF WAY FOR THE NORTH HALF OF SOUTH $208^{\rm TE}$ STREET, LYING WEST OF A LINE THAT IS 30.00 FEET WEST OF AND PARALLEL WITH THE EAST LINE OF THE NORTHWEST QUARTER OF SECTION 9, TOWNSHIP 22 NORTH, RANGE 4 EAST, W.M. AND ITS NORTHERLY EXTENSION (SAID EAST LINE ALSO BEING THE CENTERLINE OF $24^{\rm TE}$ AVENUE SOUTH) AND LYING EAST OF THE NORTH-SOUTH CENTERLINE OF SAID SOUTHWEST QUARTER.

CONTAINING 1,125 SQUARE FEET, MORE OR LESS.

AND EXCEPT THAT PORTION OF THE NORTHWEST QUARTER, SECTION 9, TOWNSHIP 22 NORTH, RANGE 4 EAST, W.M., KING COUNTY, WASHINGTON, INCLUDED WITHIN STRIPS OF LAND DESCRIBED AS FOLLOWS:

ALL THAT 30 FOOT WIDE RIGHT OF WAY FOR THE SOUTH HALF OF SOUTH 208^{TR} STREET, LYING WEST OF A LINE THAT IS 30.00 FEET WEST OF AND PARALLEL WITH THE EAST LINE OF SAID NORTHWEST QUARTER AND ITS NORTHERLY EXTENSION (SAID EAST LINE ALSO BEING THE CENTERLINE OF 24^{TH} AVENUE SOUTH) AND LYING EAST OF THE NORTH-SOUTH CENTERLINE OF SAID NORTHWEST QUARTER.

CONTAINING 1,125 SQUARE FEET, MORE OR LESS.

ALL THAT 60 FOOT WIDE RIGHT OF WAY FOR SOUTH 210^{TH} STREET, LYING WEST OF THE WESTERLY RIGHT OF WAY MARGIN OF 24^{TH} AVENUE SOUTH AND LYING EAST OF THE NORTH-SOUTH CENTERLINE OF SAID NORTHWEST QUARTER.

CONTAINING 2,250 SQUARE FEET, MORE OR LESS.

Port row - 68.doc

Page 3 of 4

KPG

TACOMA SEATTLE

ALL THAT 60 FOOT WIDE RIGHT OF WAY FOR SOUTH 212^{78} STREET, LYING WEST OF THE WESTERLY RIGHT OF WAY MARGIN OF 24^{78} AVENUE SOUTH AND LYING EAST OF THE NORTH-SOUTH CENTERLINE OF SAID NORTHWEST QUARTER.

CONTAINING 2,250 SQUARE FEET, MORE OR LESS.

ALL THAT 30 FOOT WIDE RIGHT OF WAY FOR SOUTH 214TH STREET, LYING EAST OF THE SOUTHERLY EXTENSION OF THE EAST LINE OF LOT 7, PLAT OF LINDA LOU AS RECORDED IN VOLUME 57 OF PLATS, PAGE 54, RECORDS OF SAID COUNTY AND LYING WEST OF THE WESTERLY RIGHT OF WAY MARGIN OF 24TH AVENUE SOUTH.

CONTAINING 946 SQUARE FEET, MORE OR LESS.

ALL THAT 30 FOOT WIDE RIGHT OF WAY FOR $22^{\rm HD}$ AVENUE SOUTH, LYING SOUTH OF THE SOUTHERLY RIGHT OF WAY MARGIN OF SOUTH $214^{\rm TH}$ STREET AND LYING NORTH OF THE NORTHERLY RIGHT OF WAY MARGIN OF SOUTH $216^{\rm TH}$ STREET.

CONTAINING 1,005 SQUARE FEET, MORE OR LESS.

ALL THAT 60 FOOT WIDE RIGHT OF WAY FOR 21^{87} AVENUE SOUTH, LYING SOUTH OF THE SOUTHERLY RIGHT OF WAY MARGIN OF SOUTH 212^{78} STREET AND LYING NORTH OF THE NORTHERLY RIGHT OF WAY MARGIN OF SOUTH 216^{78} STREET, EXCEPT ALL THAT 60 FOOT WIDE RIGHT OF WAY FOR SOUTH 214^{78} STREET.

CONTAINING 2,010 SQUARE PEET, MORE OR LESS.

ALL THAT 30 FOOT WIDE RIGHT OF WAY FOR 20^{TH} AVENUE SOUTH, LYING SOUTH OF THE EASTERLY EXTENSION OF THE SOUTH LINE OF KING COUNTY SHORT PLAT NO. 978039, AS RECORDED UNDER RECORDING NO. 8008270718, RECORDS OF SAID COUNTY AND LYING NORTH OF THE NORTHERLY RIGHT OF WAY MARGIN OF SOUTH 216^{TH} STREET.

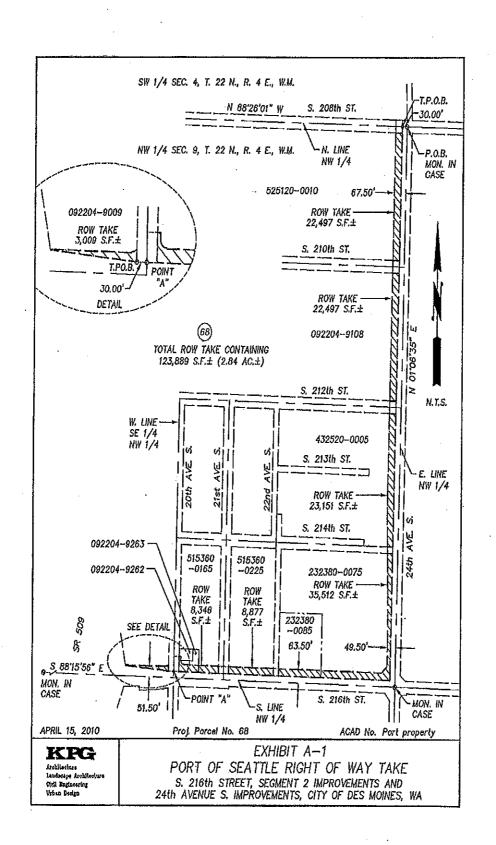
TACOMA: SFAITLE

CONTAINING 2,152 SQUARE FEET, MORE OR LESS.

TOTAL RIGHT OF WAY TAKE CONTAINING 123,889 SQUARE FEET, MORE OR LESS.



Port row - 68,doc



SECOND ADDENDUM TO THE FIRST DEVELOPMENT AGREEMENT REGARDING COMPENSATION FOR DEDICATED AND DEEDED RIGHTS OF WAY AND PURCHASE OF RIGHT OF WAY FRONTAGE

Port of Seattle
Slope and Utility Easement
EXHIBIT IV

After Recording, Return to:

CITY OF DES MOINES ATTN: CITY ATTORNEY 21630 11th Avenue South Des Moines, WA 98198-6398

SLOPE AND UTILITY EASEMENT

Grantor: Port of Seattle

Grantee: City of Des Moines, Washington

Abbreviated Legal: SW1/4, 04-22-04 and NW 1/4, 09-22-04

Tax Parcel No.: 232380-0085, 515360-0225, 515360-0165, 092204-9262, 092204-9263, 092204-9009, 232380-0075, 432520-0005, 092204-9108,

525120-0010

Project Parcel No: 68

THIS	EASEMENT	AGREEMENT,	made	this	day d	эf
	, 2010,	by and between	The Port	of Seattle,	a Washingto	n
municipal co	orporation, ("Gra	intor" herein), an	id the Cl	TY OF DE	S MOINES,	а
municipal co	rporation of the	State of Washingt	ton, ("Gra	ntee" herein	1),	

WITNESSETH:

1. Grant of Easement. The Grantor, for and in consideration of valuable mutual benefits and in further consideration of the general public purpose and welfare, hereby grants and conveys to the Grantee, for the purposes set forth herein, a non-exclusive perpetual easement for the placement of public and private utility equipment, and for constructing and maintaining roadway walls and slopes in excavation and/or embankment ("Easement" herein) over, under, along, across, and through the following described real property ("Easement Area" herein) in King County, Washington.

2. Property Subject to Easement.

- a. **Property Description**. The Property subject to this Easement is legally described in Exhibit "A", attached hereto and incorporated by reference.
- b. **Easement Areas**. Except as is otherwise set forth herein, Grantee's rights shall be exercised only upon that portion of the Property legally described in Exhibit "A-1" ("Easement Areas" herein) attached hereto and incorporated by reference.
- 3. <u>Purpose</u>. Grantee shall have the right to construct, operate, maintain, repair, replace, improve, remove, and enlarge walls and/or slopes in excavation and/or embankment, and other associated features within the Easement Areas for the purpose constructing and maintaining roadway side slopes. Grantee shall also have the right to construct, operate,

maintain, repair, replace, improve, remove, and enlarge utility structures and associated features within the Easement Areas for the purpose of constructing and maintaining utilities. Such utilities may include, but is not limited to:

Utility Features.

Above and below ground handholes, conduits, vaults, switches, pedestals, transformers, fire hydrants, fire hydrant connections, water meters, valves, and all other facilities and/or appurtenances necessary and/or convenient to any and/or all of the forgoing.

Following the initial construction of all and/or a portion of its utility features, Grantee may, from time to time, construct such additional facilities as it may require for such utility features.

- 4. <u>Access.</u> Grantee shall have the right of access to the Easement Areas over and across the Property to enable Grantee to exercise its rights hereunder. Grantee shall compensate Grantor for any damage to the Property caused by the exercise of such right of access by Grantee.
- 5. Easement Areas Clearing and Maintenance. Grantee shall have the right to cut, remove and dispose of any and all brush, trees or other vegetation in the Easement Areas. Grantee shall also have the right to control, on a continuing basis and by any prudent and reasonable means, the establishment and growth of brush, trees or other vegetation in the Easement Areas.
- 6. Grantor's Use of Easement Areas. Grantor reserves the right to use the Easement Areas for any purpose so long as the use does not interfere with the easement rights herein granted. Grantor may install groundcover and shrub landscaping plantings within the Easement Areas with Grantee's prior written consent. Grantor shall not alter the ground surface and subsurface within the Easement Areas by excavation, placement of fill material, or installation of any wall or rockery, without Grantee's prior written consent. Grantee's prior written consent, where required, shall not be unreasonably withheld. Grantor shall not construct or maintain any buildings within the Easement Areas.
- 7. <u>Indemnity.</u> Grantee agrees to indemnify Grantor from and against liability incurred by Grantor as a result of Grantee's negligence in the exercise of the rights herein granted to Grantee, but nothing herein shall require Grantee to indemnify Grantor for that portion of any such liability attributable to the negligence of Grantor or the negligence of others.
- 8. Covenant Running With the Land. This Easement shall be a covenant running with the land and shall forever bind Grantors, their heirs, successors, and assigns.

9. <u>Assignment</u>. Grantee shall have the right to assign this Easement to franchised utilities in the event that Grantee needs to request undergrounding of overhead lines; provided, however, the obligations of this Easement shall be assumed by assignee.

Grantor acknowledges that the property and/or property rights conveyed herein are in consideration of a mutual benefit to be derived; and Grantors has been informed of its right to receive just compensation and have waived said rights.

The lands herein described can be found in design plans on file with the Director of the City of Des Moines Public Works in Des Moines, Washington, CIP Road Project 319.333.000.595.20.61.00 S. 216th Street Improvement, Segment 2, and CITY CIP Road Project CIP 319.131.000.595.20.61.0, 24th Avenue S. Improvements.

DATED this day of,	2010.
GRANTOR:	
PORT OF SEATTLE, a Washington municipal corporation	
	•
By: Tay Yoshitani, Chief Executive Officer Date:	
At the direction of the Port Commissioners, Port of Seattle taken at an open public meeting on theday of	
GRANTEE:	
CITY OF DES MOINES, a Washington municipal corporation	
By: Anthony Piasecki, City Manager Date:	·
At the direction of the Des Moines City Council taken at op day of, 2010.	en public meeting the

APPROVED as to form only:	
Pat Bosmans, City Attorney	Date
State of Washington	·
County of King	
agreement), as CEO (title of office	ed before me on(date of ni (name of person who signed the er), of the Port of Seattle (name of municipal cipal corporation, on behalf of said corporation.
	(Notary's stamp here) (Notary's signature)
	Notary Public in and for the State of Washington
State of Washington	
County of King	
This instrument was acknowledge acknowledgment) bysigned the	ed before me on(date of(name of person who
agreement), as	(title of officer), (name of municipal corporation), a
Washington municipal corporatio	n, on behalf of said corporation.
	(Notary's stamp here) (Notary's signature)
· . ·	
	Notary Public in and for the State of Washington

EXHIBIT A

PORT OF SEATTLE

Tax Parcel No.: 232380-0085, 515360-0225, 515360-0165, 092204-9262, 092204-9263, 092204-9009, 232380-0075, 432520-0005, 092204 -9108, 525120-0010

SLOPE AND UTILITY EASEMENT

THAT PORTION OF THE SOUTHWEST QUARTER OF SECTION 4 AND THE NORTHWEST QUARTER OF SECTION 9, ALL IN TOWNSHIP 22 NORTH, RANGE 4 EAST, W.M., KING COUNTY, WASHINGTON, DESCRIBED AS FOLLOWS:

BEGINNING AT A MONUMENT IN CASE AT THE NORTHEAST CORNER OF SAID NORTHWEST QUARTER, ALSO BEING THE INTERSECTION OF 24TH AVENUE SOUTH AND SOUTH 208TH STREET;

THENCE NORTH 88° 26' 01" WEST ALONG THE NORTH LINE OF SAID NORTHWEST QUARTER, 67.50 FEET TO THE NORTHERLY EXTENSION OF A LINE THAT IS 67.50 FEET WEST OF AND PARALLEL WITH THE EAST LINE OF SAID NORTHWEST QUARTER (SAID EAST LINE ALSO BEING THE CENTERLINE OF 24TH AVENUE SOUTH), AND THE TRUE POINT OF BEGINNING;

THENCE NORTH 01° 06' 35" EAST ALONG SAID NORTHERLY EXTENSION, 30.00 FEET TO A LINE THAT IS 30.00 FEET NORTH OF AND PARALLEL WITH THE NORTH LINE OF SAID NORTHWEST QUARTER:

THENCE NORTH 88° 26' 01" WEST ALONG SAID PARALLEL LINE, 9.00 FEET TO THE NORTHERLY EXTENSION OF A LINE THAT IS 76.50 FEET WEST OF AND PARALLEL WITH THE EAST LINE OF SAID NORTHWEST QUARTER (SAID EAST LINE ALSO BEING THE CENTERLINE OF 24TH AVENUE SOUTH);

THENCE SOUTH 01° 06' 35" WEST ALONG SAID NORTHERLY EXTENSION AND ALONG SAID PARALLEL LINE, 1751.95 FEET:

THENCE SOUTHERLY ON A CURVE TO THE LEFT WHOSE CENTER BEARS SOUTH 80° 53' 25" EAST, 6058.50 FEET, AN ARC DISTANCE OF 227.00 FRET;

THENCE SOUTH 01° 02' 16" EAST, 255.41 FEET;

THENCE SOUTHERLY ON A CURVE TO THE RIGHT WHOSE CENTER BEARS SOUTH 88° 57' 44" WEST, 5941.50 FEET, AN ARC DISTANCE OF 222.71 FEET TO A LINE THAT IS 58.50 FEET WEST OF AND PARALLEL WITH THE EAST LINE OF SAID NORTHWEST QUARTER (SAID EAST LINE ALSO BEING THE CENTERLINE OF 24TH AVENUE SOUTH):

THENCE SOUTH 01° 06' 35" WEST ALONG SAID PARALLEL LINE, 118.16 FEET:

THENCE SOUTH 46°.25' 19" WEST, 34.19 FEET TO A LINE THAT IS 70.50 FEET NORTH OF AND PARALLEL WITH THE SOUTH LINE OF SAID NORTHWEST QUARTER (SAID SOUTH LINE ALSO BEING THE CENTERLINE OF SOUTH 216TH STREET);

THENCE NORTH 88° 15' 56" WEST ALONG SAID PARALLEL LINE, 1169.40 FEET;

THENCE NORTHWESTERLY ON A CURVE TO THE RIGHT WHOSE CENTER BEARS NORTH 01° 44' 04" EAST, 13.50 FEET, AN ARC DISTANCE OF 21.11 FEET;

Port esmt - 68.doc

Page 1 of 3

KPG TACOMA-SEATTLE THENCE NORTH 01° 18' 27" EAST, 45.44 FEET;

THENCE NORTH 88° 41' 33" WEST, 48.46 FEET TO THE WEST LINE OF THE SOUTHEAST QUARTER OF SAID NORTHWEST QUARTER;

THENCE SOUTH 01° 06' 10" WEST ALONG SAID WEST LINE, 27,40 FEET TO POINT "A";

THENCE SOUTH 88° 41' 33" EAST, 39.36 FEET;

THENCE SOUTH 01° 18' 27" WEST, 17.04 FEET;

THENCE SOUTHEASTERLY ON A CURVE TO THE LEFT WHOSE CENTER BEARS SOUTH 88° 41' 33" EAST, 19:50 FEET, AN ARC DISTANCE OF 30.49 FEET TO A LINE THAT IS 65.50 FEET NORTH OF AND PARALLEL WITH THE SOUTH LINE OF SAID NORTHWEST QUARTER (SAID SOUTH LINE ALSO BEING THE CENTERLINE OF SOUTH 216TH STREET);

THENCE SOUTH 88° 15' 56" EAST ALONG SAID PARALLEL LINE, 1.00 FEET;

THENCE SOUTH 01° 18' 27" WEST, 2.00 FEET TO A LINE THAT IS 63.50 FEET NORTH OF AND PARALLEL WITH THE SOUTH LINE OF SAID NORTHWEST QUARTER (SAID SOUTH LINE ALSO BEING THE CENTERLINE OF SOUTH 216TH STREET);

THENCE SOUTH 88° 15' 56" EAST ALONG SAID PARALLEL LINE, 1172.31 FEET;

THENCE NORTH 46° 25' 19" EAST, 42.64 FEET TO A LINE THAT IS 49.50 FEET WEST OF AND PARALLEL WITH THE EAST LINE OF SAID NORTHWEST QUARTER (SAID EAST LINE ALSO BEING THE CENTERLINE OF 24TH AVENUE SOUTH);

THENCE NORTH 01° 06' 35" EAST ALONG SAID PARALLEL LINE, 119.10 FEET;

THENCE NORTHERLY ON A CURVE TO THE LEFT WHOSE CENTER BEARS NORTH 88° 53' 26" WEST, 6950.50 FEET, AN ARC DISTANCE OF 223.04 FEET;

THENCE NORTH 01° 02' 16" WEST, 265.41 FEET;

THENCE NORTHERLY ON A CURVE TO THE FIGHT WHOSE CENTER BEARS NORTH 88° 57' 44" EAST, 6049.50 FEET, AN ARC DISTANCE OF 226.75 FEET TO A LINE THAT IS 67.50 FEET WEST OF AND PARALLEL WITH THE EAST LINE OF SAID NORTHWEST QUARTER (SAID EAST LINE ALSO BEING THE CENTERLINE OF 24TH AVENUE SOUTH);

THENCE NORTH 01° 06' 35" EAST ALONG SAID PARALLEL LINE AND ALONG ITS NORTHERLY EXTENSION, 1721.88 FEET TO THE TRUE POINT OF BEGINNING.

CONTAINING 33,199 SQUARE FEET, MORE OR LESS.

TOGETHER WITH THAT PORTION OF THE NORTHWEST QUARTER OF SECTION 9, TOWNSHIP 22 NORTH, RANGE 4 EAST, W.M., IN KING COUNTY, WASHINGTON, DESCRIBED AS FOLLOWS:

BEGINNING AT SAID POINT "A";

Port esmt - 68.doo

Page 2 of 3

KPG

TACOMA: SEATTLE

THENCE SOUTH 01° 06' 10" WEST ALONG THE WEST LINE OF THE SOUTHEAST QUARTER OF SAID NORTHWEST QUARTER, 71,60 FEET TO A LINE THAT IS 30.00 FEET NORTH OF AND PARALLEL WITH THE SOUTH LINE OF SAID NORTHWEST QUARTER (SAID SOUTH LINE ALSO BEING THE CENTERLINE OF SOUTH 216TH STREET);

THENCE NORTH 88° 15' 56" WEST ALONG SAID PARALLEL LINE, 30.00 FEET;

THENCE NORTH 83° 48' 36" WEST ALONG THAT CERTAIN LINE AS DESCRIBED IN DEED RECORDED UNDER RECORDING NUMBER 7201180290, RECORDS OF KING COUNTY, WASHINGTON AND ALONG THAT CERTAIN LINE AS DESCRIBED IN EXHIBIT "A" OF STIPULATED JUDGMENT AND DECREE OF APPROPRIATION AS TO ITEM NO. 3, KING COUNTY SUPERIOR COURT CAUSE NUMBER 753046, A DISTANCE OF 257.45 FEET TO AN ANGLE POINT IN SAID LINE AS DESCRIBED IN SAID EXHIBIT "A";

THENCE NORTH 10° 57' 47" WEST ALONG SAID LINE AS DESCRIBED IN SAID EXHIBIT "A", A DISTANCE OF 1.54 FEET TO A LINE THAT IS 51.50 FEET NORTH OF AND PARALLEL WITH THE SOUTH LINE OF SAID NORTHWEST QUARTER (SAID SOUTH LINE ALSO BEING THE CENTERLINE OF SOUTH 216TH STREET) AND THE TRUE POINT OF BEGINNING;

THENCE CONTINUING NORTH 10° 57' 47" WEST ALONG SAID LINE AS DESCRIBED IN SAID EXHIBIT "A", A DISTANCE OF 3.08 FEET TO A LINE THAT IS 54,50 FEET NORTH OF AND PARALLEL WITH THE SOUTH LINE OF SAID NORTHWEST QUARTER (SAID SOUTH LINE ALSO BEING THE CENTERLINE OF SOUTH 216TH STREET);

THENCE SOUTH 88° 15' 56" EAST ALONG SAID PARALLEL LINE, 228.91 FEET;

THENCE NORTHEASTERLY ON A CURVE TO THE LEFT WHOSE CENTER BEARS NORTH 01° 44' 04" EAST, 26.50 FEET, AN ARC DISTANCE OF 41.82 FEET;

THENCE NORTH 01° 18' 27" EAST, 47.56 FEET;

THENCE SOUTH 88° 41'33" EAST, 1.54 FEET TO A LINE THAT IS 30,00 FEET WEST OF AND PARALLEL WITH THE WEST LINE OF THE SOUTHEAST QUARTER OF SAID NORTHWEST QUARTER;

THENCE SOUTH 01° 06' 10" WEST ALONG SAID PARALLEL LINE, 68.94 FEET;

THENCE SOUTHWESTERLY ON A CURVE TO THE RIGHT WHOSE CENTER BEARS NORTH 45° 47' 45" WEST, 19.50 FEET, AN ARC DISTANCE OF 16.18 FEET TO A LINE THAT IS 53.50 FEET NORTH OF AND PARALLEL WITH THE SOUTH LINE OF SAID NORTHWEST QUARTER (SAID SOUTH LINE ALSO BEING THE CENTERLINE OF SOUTH 216TH STREET);

THENCE NORTH 88° 15' 56" WEST ALONG SAID PARALLEL LINE, 1.00 FEET;

THENCE SOUTH 01° 18' 27" WEST, 2.00 FEET TO A LINE THAT IS 51.50 FEET NORTH OF AND PARALLEL WITH THE SOUTH LINE OF SAID NORTHWEST QUARTER (SAID SOUTH LINE ALSO BEING THE CENTERLINE OF SOUTH 216TH STREET);

THENCE NORTH 88° 15' 56" WEST ALONG SAID PARALLEL LINE, 241.31 FEET TO THE TRUE POINT OF BEGINNING.

CONTAINING 990 SQUARE FEET, MORE OR LESS.

TOTAL AREA CONTAINING 34,189 SQUARE FEET, MORE OR LESS.

Port esmt - 68,doc

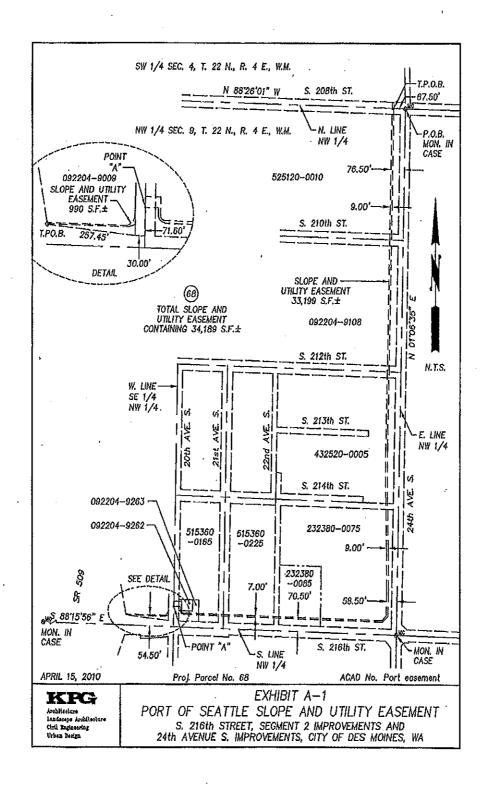
Page 3 of 3

KPG

TACOMA: SEATTLE

SO CONT THE SHE

Page 50



		,		·.		
		* .				
		·				
	•					
						-
			·			
	•		,			
•						
	•					

SECOND ADDENDUM TO THE FIRST DEVELOPMENT AGREEMENT REGARDING COMPENSATION FOR DEDICATED AND DEEDED RIGHTS OF WAY AND PURCHASE OF RIGHT OF WAY FRONTAGE

Port of Seattle
Temporary Construction License **EXHIBIT V**

Version 2.6 (092310) Page 52

Return Address: City of Des Moines Attn: City Attorney 21630 11th Avenue So. Des Moines, WA 98198-6398

TEMPORARY CONSTRUCTION LICENSE AGREEMENT

SOUTH 216TH STREET IMPROVEMENT (19th Ave S. to 24th Ave S.) and 24th AVENUE SOUTH IMPROVEMENTS (S. 216th St to S. 208th St.)

In consideration of the transportation, sidewalk, utility and general aesthetic improvements planned to occur immediately adjacent to property that is subject to this license as a result of the above S. 216th Street and 24th Avenue S. Improvements (collectively, the "Mutual Benefits"), the Port of Seattle, a Washington municipal corporation ("Grantor") hereby grants to the City of Des Moines, a Washington municipal corporation ("Grantee"), its contractors, employees, agents, successors and assigns, the right to enter upon land known as King County Assessor's Parcel Numbers 232380-0085, 515360-0225, 515360-0165, 092204-9262, 092204-9263, 092204-9009, 232380-0075, 432520-0005, 092204 -9108, and 525120-0010 located adjacent to 24th Avenue S and S. 216th Street Des Moines, WA 98198, as required for the purpose of placing personnel and equipment on said premises to re-construct driveway access. restore fences, utility services, mailboxes, plantings, walls and/or walkways to match newly constructed roadway and sidewalk grades within right of way as shown in the plans and specifications found on file in the Public Works Department.

SPECIAL STIPULATIONS

- 1. The City of Des Moines agrees, to the extent practicable, to leave the property in as good condition as existed on the day construction commenced. This shall include the timely removal of any and all debris, rubbish or combustible material resulting from construction activities.
- 2. Construction may include, but is not limited to, removal and installation of drainage structures on the alignment of S. 210th Street and/or S. 208th Street as provided in the final plans and specifications for the Transportation Gateway Project 24th Avenue S Improvements. These streets are being vacated by Grantee to Grantor and, following final acceptance from the contractor, the above-referenced drainage structures located outside the right of way and on Grantor's property will become the property of the Grantor who will be responsible for ongoing ownership, operation, maintenance, replacement and/or improvement of these facilities at no cost to Grantee.

3. This license shall remain in force during construction and until such time as the street improvements have been accepted for operation and maintenance by the City of Des Moines, or until December 31, 2012, whichever is later. Specific details concerning the public street improvements may be found on maps, plans, and specifications on file in Grantee's Public Works Department. 4. Grantee, its agents and assigns, will notify Grantor of its construction schedule, and will, to the greatest extent practicable, schedule the construction activity so as to minimize any inconvenience to the property. Grantor authorizes and appoints Grantee as its agent and attorney-in-fact to make application for any and all permits required to complete the project. The rights herein granted shall include all incidental rights, including but not limited to, rights of ingress and egress necessary to properly perform the work indicated for construction of the project. Grantee and those entitled to exercise the rights granted herein shall exercise all due diligence in their activities upon the property. Grantee hereby agrees to indemnify and hold harmless Grantor against and from any and all liability for losses, damages

and expenses on account of damage to property or injury to persons resulting from or arising out of the rights herein granted to Grantee and/or its

contractors, employees, agents, successors or assigns.

Mailing Address: Port of Seattle P.O. Box 1209 Seattle, WA 98111

Contact Person: Mark Griffin

Phone Number: (206) 787-3726 (day) ;______(evenings)